



ELGIN - ST. THOMAS

share the road

 Obey all traffic laws, signs and signals Bicycles are vehicles under the Highway Traffic Act and should be respected

clearance when passing bikes Be patient, older pedestrians may need

Stay alert, slow down and be prepared for the unexpected

 Obey all traffic laws, signs and signals Signal all turns Ride one metre from the curb

 Bikes are required to have a horn or bell, white light on the front and red reflectors or red light on the back When cycling on trails, pedestrians have the right of way; please use bell/horn when passing

 Where there is no sidewalk, walk facing traffic Make sure drivers see you before you cross Cross only when traffic has come to a complete stop Watch for traffic turning at intersections or driveways





Aylmer-Port Burwell Tour • 58 kms Aylmer Museum, Wind Interpretive Centre (Brown Rd at Nova Scotia Ln), Port Burwell Marine Museum and Historic Lighthouse (18 Pitt St, Port Burwell) & HMCS Ojibwa Submarine Museum of Naval History (3 Pitt St, Port Burwell)

Sparta Wine Tour • 35 kms

HISTORIC CYCLING ROUTES he following routes, difficulty notes and listed attractions are rom Paul Baldwin's Cycle Historic Elgin.

B (22 Erieus St, Port Burwell) • Marine Museum (18 Pitt St, Port Burwell) • HMCS Ojibwa pmarine Museum of Naval History (3 Pitt St, Port Burwell) • Port Burwell Provincial Park

(mild challenge: one big hill) Start/Finish: Aylmer • Jamestown (47456 Rush Creek Ln, near Port Bruce at corner of Jamestown Ln) • Dunboyne Church Cemetery (49500 Calton Ln, Malahide)

For Additional Resources:

The Elgin Hiking Trail

975. The trail is now 41 kilometres long and links Port Stanley wit

available west of Hwy 4 on all cross roads south of St. Thomas (i.e. Southdale Line, John Wise Line, Fruit Ridge Line, Sparta Line).

Flnd out more at www.elginhikingtrailclub.org





www.elgintourist.com





www.railwaycitytourism.com

E. M. Warwick Conservation Area

PORT GLASGOW

Beattie Access Park

Port Glasgow Marina & Beach



Crane Conservation Area

Fingal Wildlife Management Area

A 扮 帕 云























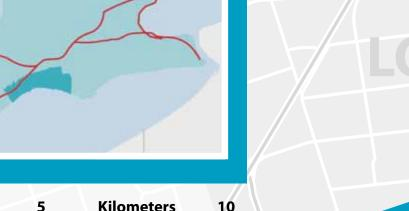














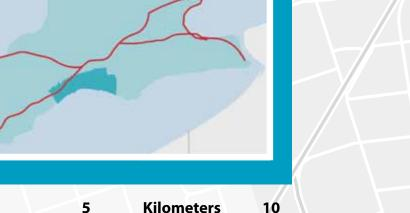


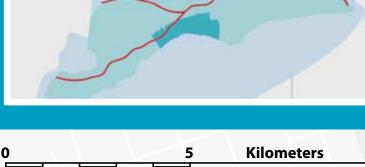




























BELMONT















Port Stanley Main Beach

This map has been developed as an aid to cyclists and walkers. The Elgin St. Thomas Health Unit o/a Elgin St. Thomas Public Health assumes no responsibility for the accuracy of this map or for the safe

St. Thomas Health Unit o/a Elgin St. Thomas Public Health as a result of user acts or omissions. Note: routes and facilities shown require different skill levels and are subject to change without notice.

Photo Credits - Elgin Hiking Trail photo (cover, top left) courtesy of Brian Wilsdon; all others courtesy of Relish Marketing & Promotions Inc., unless otherwise indicated.

Map design and layout by Relish Marketing & Promotions Inc., ©2015. This map may not be reproduced in whole or in part without prior written permission from Relish Marketing & Promotions Inc. and Elgin St. Thomas Public Health.

conditions of traffic, roads and facilities. Users are solely responsible for any risks encountered in the use or operation of facilities and for their own safety and for any loss, costs or expenses incurred by the Elgin













Whistlestop Trail ▶



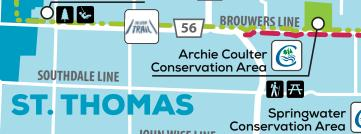


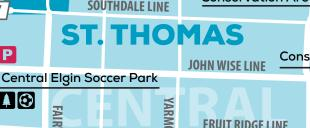


Glover Park

Port Stanley Little Beach











Elgin County Roads

Municipal Roads

Elgin Hiking Trail

Sparta Wine Tour

Historic Cycle Route

Approximately 35 km

Bike Routes



PORT BRUCE



Yarmouth Natural Heritage Area



Lake Whittaker

South Dorchester Community Hall Green Space

A & A A O K TO

Aylmer Wildlife Management Area

Conservation Area

GLENCOLIN LINE

Calton Swamp Wetland Complex

42







Amish Country Tour Approximately 37 km Aylmer-Port Burwell Tour Approximately 58 km

•••• ____ •••••

Horseshoes Kayak/SUP Rentals Lake

Lifeguard

▲ Camping

A Picnic Area Beach/Swimn Bird Watching **₹** Play Equipment/Swings **Boat Launch** Public School Senior's Centre Change Rooms Skateboard Park Ski Trail Community Centre Soccer Pitch Concession Stand Splash Pad

A Park Pavilion

Tennis

Washroom Wheelchair Accessible

Police Station

Hospital





Port Burwell Provincial Park



STRAFFORDVILLE

19/



www.thegreattrail.ca



more time to cross the road JUST DRIVE

 Ride past parked cars as if all the car doors were open • Ride in a straight line on the right hand side of the road Wear a helmet and bright clothing

PEDESTRIAN

 Wear bright clothing with reflective strips when walking in dusk or darkness When walking on trails, keep right to allow others to pass



same road, same rules, same rights



Bayham • Short Trip 12 kms (an easy ride); Long Trip 36kms (challenging: paved but a number of hills)
Start/Finish: Port Burwell • Trinity Anglican Church (25 Pitt St, Port Burwell) • Grey Gables

Aylmer, Malahide & Port Bruce • 39 kms

Our Amish Neighbours • 34 kms (easy ride) Start/Finish: Aylmer • Ontario Police College (10716 Hacienda Rd, Aylmer)

NEWBURY

 Check for bicyclists before opening your car door Always look for pedestrians and cyclists before turning

Be patient, slow down and give one metre

• Cross at marked crosswalks or traffic lights, not in the middle of the block or between parked cars


Cycling Safety Cycling and the Law

yclists you have the same rights and responsibilities to obey traffic laws as drivers. Here are some of the fines that apply specifically to cyclists under

- **Improper lighting: \$110** Your bike must have a white front light and a red rear light or reflector if you ride between 1/2 hour before sunset and
- No helmet: \$80 Every cyclist under the age of 18 must wear an
- **No bell or horn: \$110** A bike must have a bell or horn in good
- Not stopping for traffic signals and signs: \$110-\$325 You must stop
- **Dooring cyclists:** \$365 drivers are responsible for checking to ensure
- **I-metre passing: \$110 and 2 demerit points** drivers are required to leave a one-metre distance where possible when passing cyclists.







iding on sidewalks while they learn to ride. Contact your local municipality for information about cycling by-laws.

Cycling on Sidewalks

he sidewalk when they are learning to ride. Please contact your local

ding on the sidewalk does not eliminate the risk of a car and bike collision veling on the sidewalk is a contributing factor in 30 per cent of car and bike

What to teach young cyclists about cycling on the sidewalk

- \circ Always yield to pedestrians. Let on and walk your blke or put your foot dow
- Always walk your bike through a crosswalk or crossover (fines apply if
- Use a bell or horn to let pedestrians know that you are there.
- Make eye contact with drivers. Assume that drivers don't see you. Look for cars in driveways, laneways and at intersections and be prepared
- Expect pedestrians to exit from stores.
- Parents should not ride on the sidewalk with their children. Instead, parents should ride on the roadway beside their child. This gives the child an opportunity to observe the parent practising safe cycling skills and demonstrating the proper hand signals.

Correct Helmet Fitting

Just remember 2-4-1: **Two** fingers above your eyebrows to the bottom of your helmet.

Four fingers to make a "V" shape around the bottom of your ears.














- 0,500 steps equals about 5 ki 10 400 steps equals about 8 l





ST. THOMAS WATER TOWER LN

Heritage Homes Walking Routes For descriptions of the locations on the tour and a downloadable map,

please visit www.railwaycitytourism.com.

Courthouse Area Heritage Homes Walking Route

 96 Metcalfe St - Harding-Ball House, 1872 • 95 Metcalfe St - Coyne House, 1858 • 5 Wellington St - Two-Story Italianate Home, 1878 • 105 Metcalfe St - Italianate Home, 1872 1 Wellington St - McLachlin House 1878 • 2 Prince Albert St - Queen Anne Style Home, 1892 • 97 Stanley St – St. Thomas Smith House, 1932

Church Area Heritage Homes Walking Route

- 30 Talbot St The Elgin Military Museum, 1852 55 Stanley St Regency Cottage, 1876
- 35 William St Colonial, 1860 • 50 William St - Gothic Home, 1861 • 56 William St - Unusual Queen Anne House, 1873
- 86 Talbot St Murdock McKenzie House, 1842 1 St. Anne's Place Georgian Cottage, 1855
- 39 William St Richard Traverse House, 1855 55 Walnut St Old St. Thomas Church, 1824
- 20 Walnut St Board and Batten Clad Cottage, 1860
 - 31 Stanley St Home Built of Railway Paving Blocks, 1920s





Historic Cycle Routes

from Paul Baldwin's Cycle Historic Elgin.

Wabash Station (Hiawatha St & Meda St, St. Thomas) • South Western Tractor Underpass (SE of Wellington Rd on Crescent Ave) • Site of C&O Roundhouse (N/E corner of Wilson Ave & Elm St) • Pinafore Park (95 Elm St) • LTPS C&O (N/E corner of Wilson Ave & Elm St) • Site of MCR Shops (225 Wellington St, now Elgin Railway Museum) • CPR – Woodworth Ave, St. Thomas) • CASO Station — Canada Southern Railway Station (750 Talbot St, St. Thomas)


Contact Information

YLMER POLICE

ST. THOMAS POLICE SERVICES

GIN ST. THOMAS JBLIC HEALTH



















LOWER THAMES VALLEY

KETTLE CREEK

ELGIN COUNTY TOURISM

ST. THOMAS TOURISM







A & A & Q N A A



Search for Citizens 4 Active Transportation on Faceboo



Ward McKenna Conservation Area

Centennial Park

Provincial Highways Elgin County Roads Municipal Roads Paved Recreational Trails Unpaved Recreational Trails Elgin Hiking Trail

Bike Routes Lake Erie Waterfront Trail Bike Lanes

> Multi-Purpose Pad Outdoor Fitness Equipment

Outdoor Skating

Soccer Pitch

Splash Pad

Tennis

★ Trail

Volleyball

Washroom

& Wheelchair Accessible

Courthouse Area Heritage Homes • — • • — • •

Arena **Bandshell** Baseball Diamond Basketball Batting Cage

Outdoor Swimming Pool A Park Pavilion Beach/Swimming A Picnic Area Play Equipment/Swings

Bird Watching Boat Launch Public School **△** Camping Senior's Centre Change Rooms Skateboard Park 🚰 Ski Trail

Community Centre ■ Concession Stand Curling **★** Disc Golf Dog Park

Fishing Football

Golf Course Horseshoes

Kayak/SUP Rentals **Lake ♣** Lifeguard

Wildlife Building * Monument

Police Station Hospital